Surname	Centre Number	Candidate Number
Other Names		0
GCSE - NEW		



C111U20-1

eduqas Part of WJEC

GEOGRAPHY A – Component 2 Environmental and Developmental Issues

TUESDAY, 5 JUNE 2018 – AFTERNOON

1 hour 30 minutes

For Examiner's use only				
Question	Maximum Mark	Mark Awarded		
1	34			
2	34			
SPaG	4			
either 3	16			
or 4	16			
Total	88			

ADDITIONAL MATERIALS

In addition to this paper you may use a calculator and a ruler if required.

INSTRUCTIONS TO CANDIDATES

Answer **both** questions in Section A.

Answer one question in Section B.

Use black ink or black ball-point pen. Do not use pencil or gel pen. Do not use correction fluid. Write your name, centre number and candidate number in the spaces at the top of this page.

Write your answers in the spaces provided in this booklet.

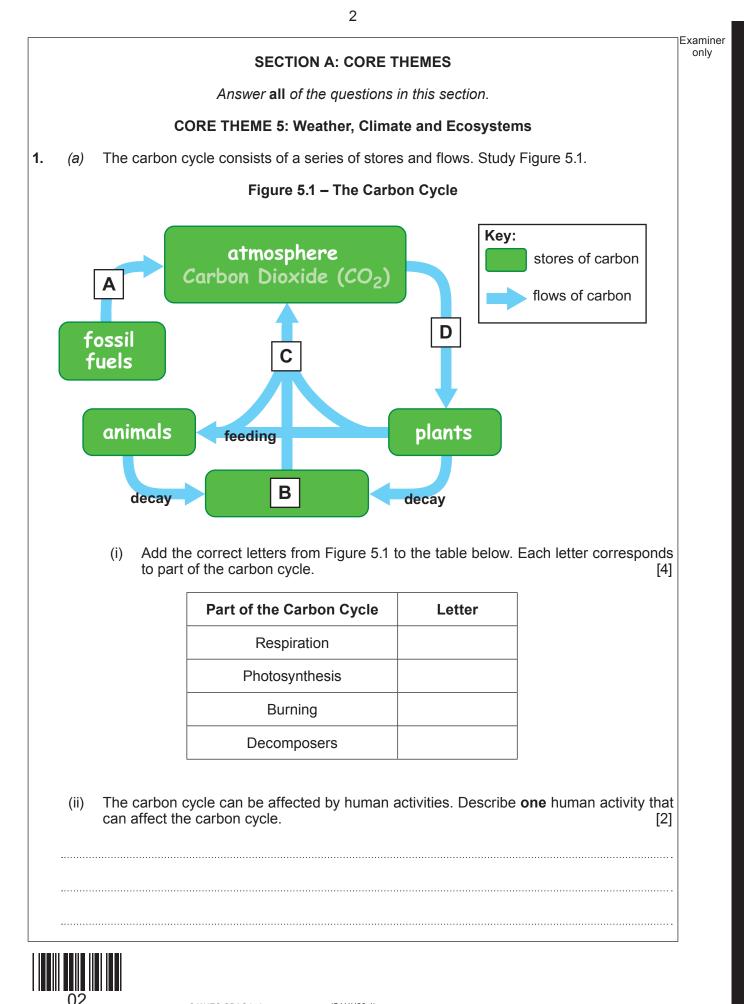
If additional space is required you should use the lined pages at the end of this booklet. The question number(s) should be clearly shown.

INFORMATION FOR CANDIDATES

The number of marks is given in brackets [] at the end of each question.

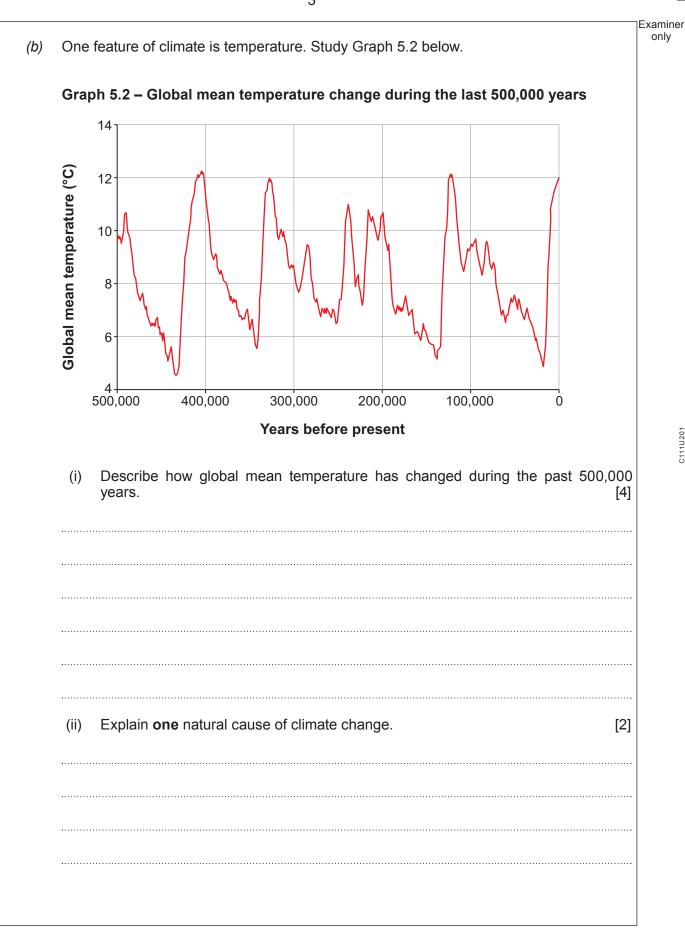
Your ability to spell, punctuate and use grammar and specialist terms accurately will be assessed in your answer to question 2 (e).



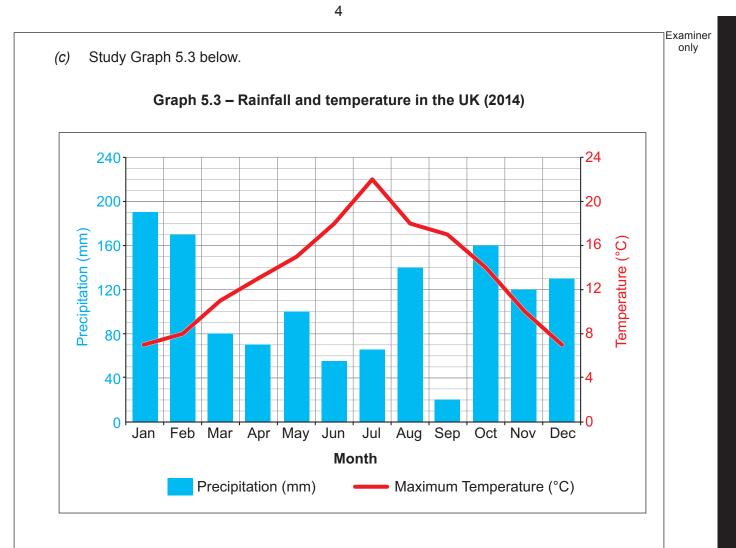


C111U201 03

3







(i) Tick (\mathcal{I}) two correct statements below. Three of the statements are incorrect. [2]

Feature on graph	Tick (√) two
The warmest month of the year is August.	
There is twice as much rainfall in August as in April.	
The annual temperature range is 22°C.	
The annual rainfall range is 170 millimetres.	
The annual rainfall range is 120 millimetres.	



© WJEC CBAC Ltd.

(ii) Climate varies in different parts of the UK. Explain why.	[6]	Examiner only
		C111U201
		C11



	Location	Maximum winc gust (mph)	
	South Uis		
	Altnaharra	a 79	
	Magilligar	n 78	
	Fair Isle	78	
	Loftus	77	
	Isles of Sci	lly 75	
	Tiree	75	
	What is the median value f mph Give one limitation of using		[1 le 5.4. [1
(ii)	mph	g mode for the data in Tab	le 5.4. [1
(ii)	mph Give one limitation of using	g mode for the data in Tab	le 5.4. [1
(ii) (iii)	mph Give one limitation of using	g mode for the data in Tab	le 5.4. [1 igh wind speeds. [2



C111U201 07

BLANK PAGE

7

PLEASE DO NOT WRITE ON THIS PAGE



© WJEC CBAC Ltd.

(e) Low pressure systems can bring hazards such as hurricanes and tropical cyclones. Study the information in the Resource Box below.

Resource Box – Information about Haiti

- Haiti had a population of 10.5 million people in 2015.
- In 2015, Haiti had a GNI per capita of US\$1,760 compared to US\$40,610 in the UK.
- Hurricane Matthew affected Haiti in October 2016.
 - Over 1000 people were killed and 1.4 million were left in need of aid.
 - Following the hurricane there was an outbreak of cholera. This is a disease that occurs when raw sewage enters the water supply.
 - Entire coffee and cocoa plantations were destroyed.
 - One hospital was destroyed and four were damaged.

Photo 5.5 – Damage to housing



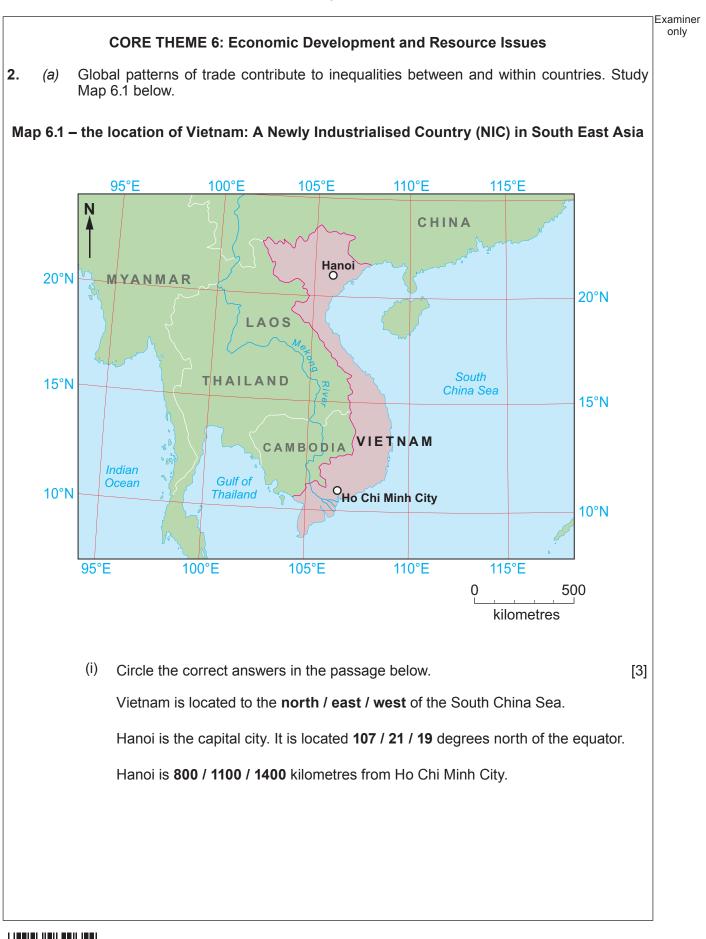


© WJEC CBAC Ltd.

C111U201 09

End of Question 1
to support your answer. [8]
help from richer countries.' To what extent do you agree with this statement? Refer to evidence in the Resource Box
nein trom richer countries







(ii) Read the terms and definitions below. Add the correct letter to each definition. One term is incorrect. [3]

Terms	Letter
Trade bloc	A
Tariffs	В
Exports	С
Quotas	D

Definition	Letter
Taxes on imports, which make foreign goods more expensive.	
A group of countries who have agreements to trade with each other.	
Limits on the amount of goods a country can import.	

There are many multinational companies (MNCs) in NICs such as Vietnam. (b) (i) State two advantages for MNCs of locating in NICs. [2] Advantage 1 Advantage 2 Explain two disadvantages caused by MNCs locating in NICs. (ii) [4]



Turn over.

C111U201 11

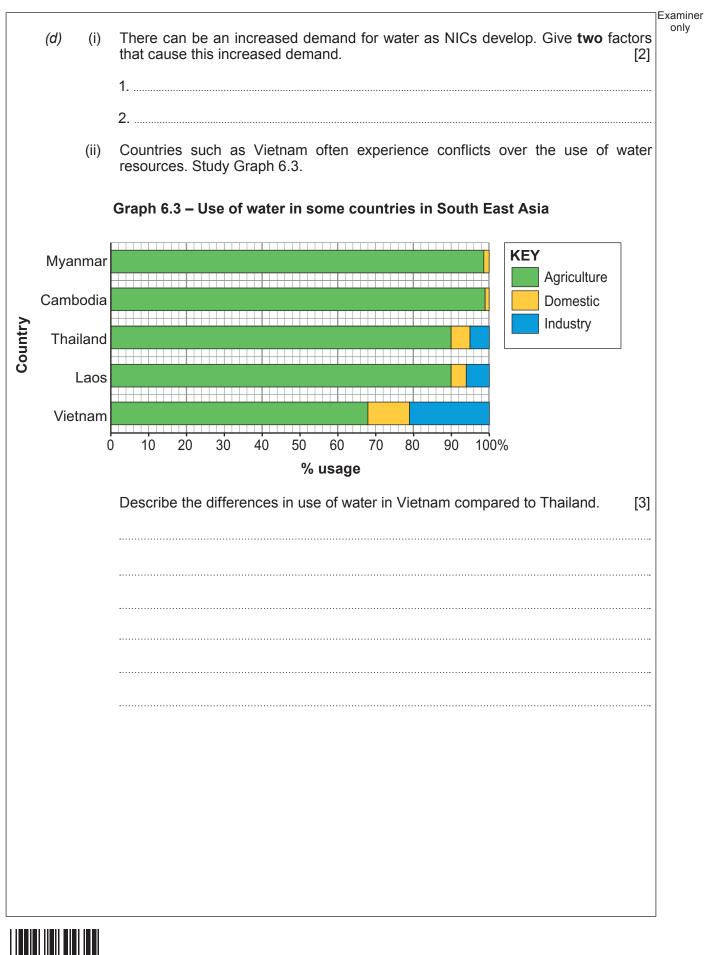
PMT

Examiner only

		Increase in income between 1988 and 2011 (US \$)	
	Poorest 10% of the population	65	
	Richest 1% of the population	11,830	
	By how many times has the ine poorest 10%? Show your worki	come of the richest 1% increased ng in the box below.	compared to the [2]
Answe	r:		
Answe (ii		qualities in NICs. Tick (✓) one stat rade.	ement in the box [1]
) Fair trade can help reduce ined		
) Fair trade can help reduce ined	rade.	[1]
) Fair trade can help reduce inec below that best describes fair to The money paid to producers is b	ased on prices on the world	[1]
) Fair trade can help reduce inec below that best describes fair to The money paid to producers is be market.	ased on prices on the world ny restrictions.	[1]
	 Fair trade can help reduce inequality below that best describes fair transformed to producers is being market. When trade takes place without an The money paid to producers is g 	ased on prices on the world ny restrictions.	[1]

13

(iii) Explain why fair trade helps reduce inequalities in NICs su	uch as Vietnam. [6]



C111U201 15

BLANK PAGE

PLEASE DO NOT WRITE ON THIS PAGE

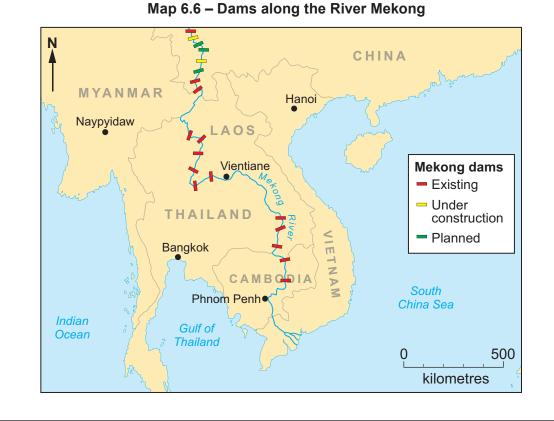


(e) The River Mekong flows through six countries before reaching the sea in Vietnam. Study the information in the Resource Box below.
Resource Box – Information about the River Mekong

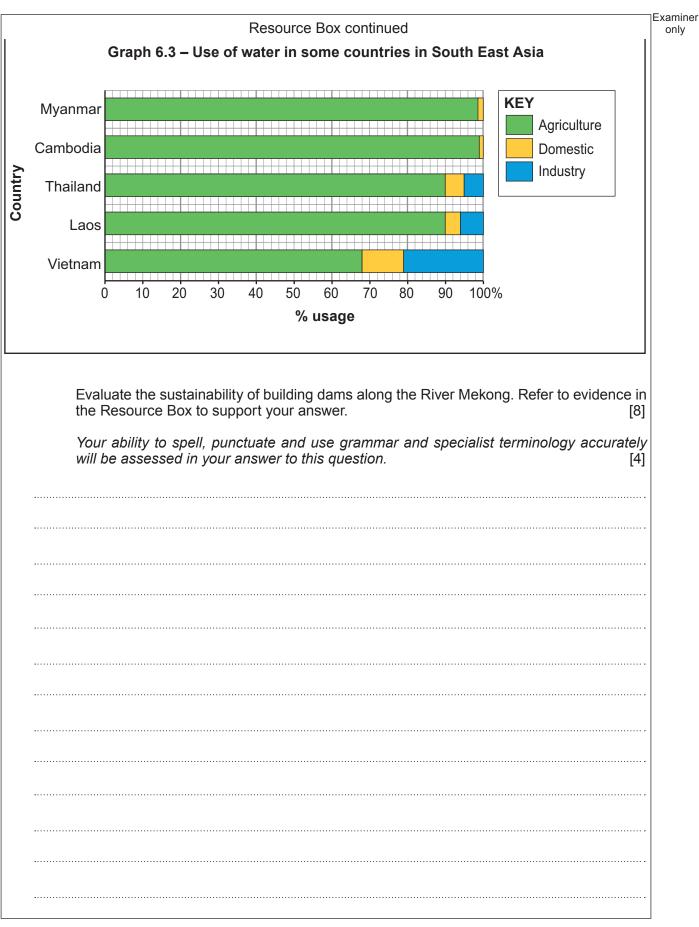
Photo 6.4 – Water from the River Mekong is used to irrigate fields. These fields, in Cambodia, are growing flowers.

er Mekong Photo 6.5 – The River Mekong e fields, in flood, Cambodia ers.











		18			
					Examiner
					only
·····					
••••••					
••••••				•••••••	
•••••••					
·····					
······					
		End of Question	2		
18	© WJEC CBAC Ltd.	(C111U20-1)			

1

BLANK PAGE

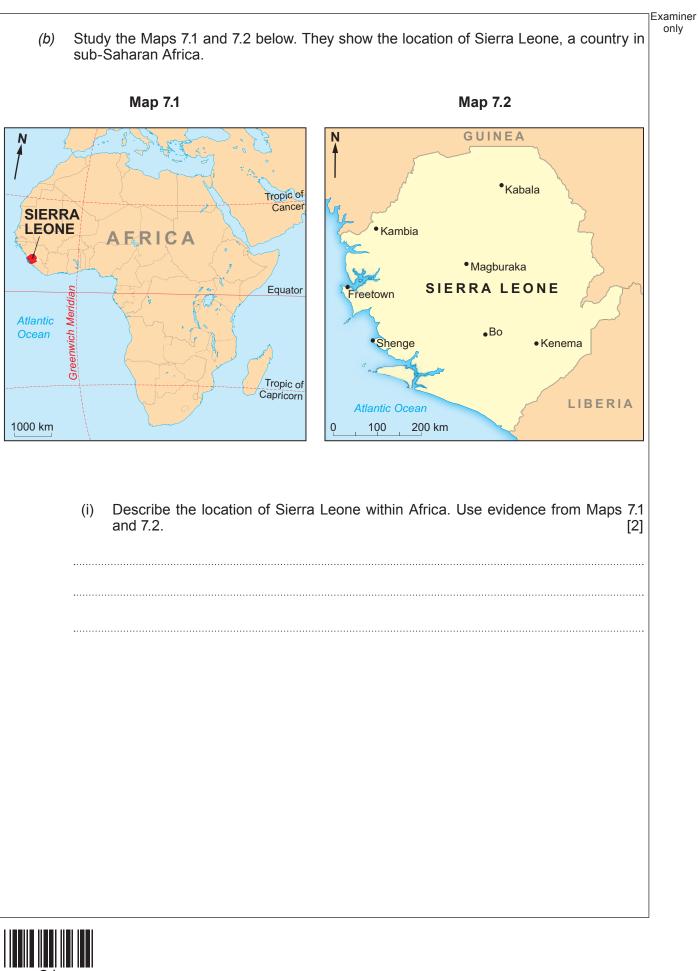
PLEASE DO NOT WRITE ON THIS PAGE



	SECTION B: OPTIONS	Exar					
	Answer one question in this section. Choose either Question 3 (Theme 7) OR Question 4 (Theme 8)						
	THEME 7: Social Development Issues						
3 . <i>(a)</i>	Low levels of social development in regions such as sub-Saharan Africa have an impact on the lives of people.						
	 Describe one way in which low levels of education can have an impact on the live of girls. 	es 2]					
	(ii) Explain why economic factors cause high birth rates in regions such as sub-Sahara Africa.	 In 1]					
20							

20





21

(ii) Sierra Leone faces health care issues such as malaria. Study the information in the Resource Box below.

Resource Box – Information about Sierra Leone

- In 2015, the GNI per capita in Sierra Leone was US\$1,560 compared to US\$40,610 in the UK.
- Sierra Leone has a good network of dirt roads connecting rural villages. These roads may not be accessible during the rainy season.
- The rainy season is from June to October.
- The population of Sierra Leone is approximately 6 million people.
- In 2013 there were 1.7 million cases of malaria.
- In 2013 approximately 4,500 people died from malaria.

Photo 7.3 – Standing water is a breeding ground for mosquitoes



Photo 7.4 – UNICEF Campaign poster from Sierra Leone



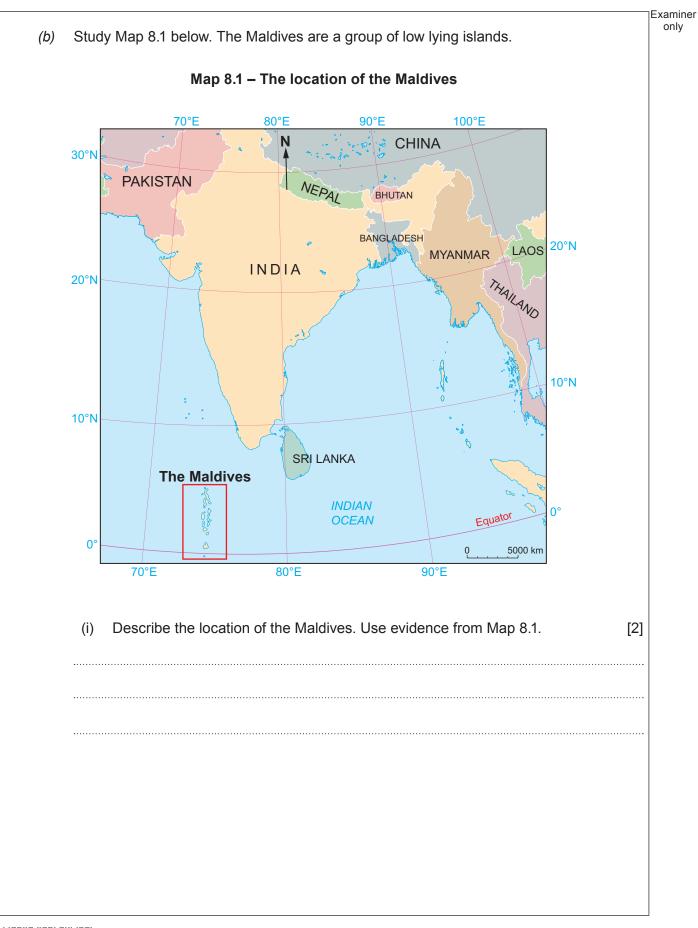


Do you agree that malaria can be easily prevented in Sierra Leone? Justify your answer by referring to evidence in the Resource Box.	[8]
	•••••••••••••••••••••••••••••••••••••••
	•••••••
	•••••••••••••••••••••••••••••••••••••••
	•••••••••••••••••••••••••••••••••••••••
	•••••••
End of Question 3	
23 © WJEC CBAC Ltd. (C111U20-1)	
23 © WJEC CBAC Ltd. (C111U20-1)	Turn over.

		THEME 8 – Environmental Challenges	
		If you have answered question 3, do not answer this question.	
4 . (a)	Climate change has impacts on the environment.		
	(i)	Describe one way in which climate change is having an impact on the natural environment. [2]	
	 (ii)	Explain why people have different views about how best to manage climate change in the UK.	









(ii) The Maldives are experiencing the effects of climate change. It is a popular tourist destination.

Resource Box – Information about the Maldives

- In 2015, the GNI per capita in the Maldives was US\$11,480 compared to US\$40,610 in the UK.
- The population of the Maldives is approximately 375,000.
- In 2015, approximately 1,250,000 tourists visited the Maldives.
- Seaplane and speedboat are popular types of transport for tourists visiting the island.
- Popular tourist activities include water sports and scuba diving.

Photo 8.2 – Beach resort in the Maldives



Photo 8.3 – Shallow coral reef with hotel rooms built on stilts, Maldives





End of Question 4 End of Question 4 END OF PAPER	Do you agree that tourism can be developed sustainably in the Maldives? Justify your answer by referring to evidence in the Resource Box.	[8]
	End of Question 4	
	END OF PAPER	

BLANK PAGE

PLEASE DO NOT WRITE ON THIS PAGE



Question number	Additional page, if required. Write the question number(s) in the left-hand margin.	Examine only
		1
	······	



Question number	Additional page, if required. Write the question number(s) in the left-hand margin.	Examiner only



Question number	Additional page, if required. Write the question number(s) in the left-hand margin.	Examiner only
		1



BLANK PAGE

PLEASE DO NOT WRITE ON THIS PAGE

